

West Strathyre

View 2: Bruaich Grid Ref: NN 556163 Date: 6th January 2017

Visualisation of forest management proposals

2017 2027

Visualisation year

Felling Phases have a rolling 5 year period and for visualisations start on the date shown above.

Phase 1 (1-5 years)

Phase 2 (6-10 years)

Phase 3 (11-15 years)

Phase 4 (16-20 years)

Phase 5 (21-25 years)

Phase 6 (26-30 years)

Phase 7 (31-35 years)

After phase 7

Second and subsequent rotation

Natural

Reserve Minimal

intervention

Long term retention

Low impact

silviculture

Neighbouring woodland

Recently felled



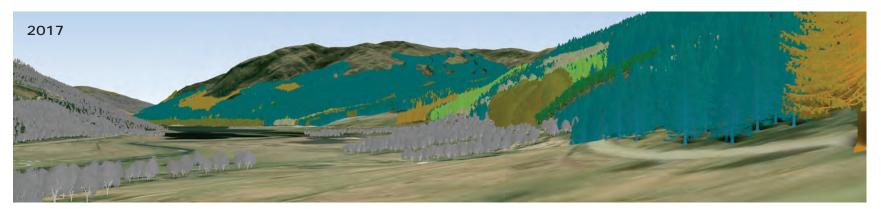
Assurance Standard.

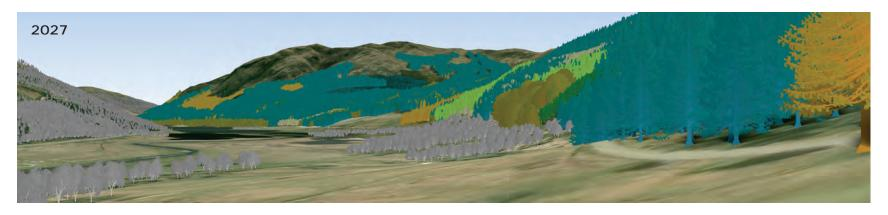













West Strathyre

View 2: Bruaich Grid Ref: NN 556163 Date: 9th January 2017

Visualisation of future habitat and species



Scotland's National Forest Estate is responsibly managed to the UK Woodland Assurance Standard.



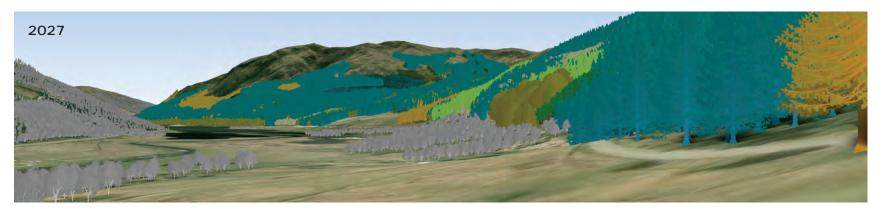
PEFC"

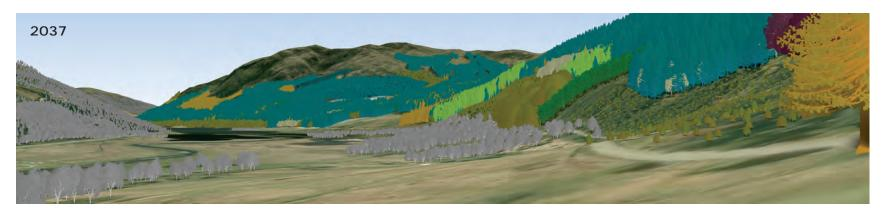
Neighbouring woodland











West Strathyre

View 2: Bruaich Grid Ref: NN 556163 Date: 9th January 2017

Visualisation of future habitat and species

Visualisation year

2027

2037

Sitka spruce

Norway spruce

Scots pine

Lodgepole pine

Larch

Douglas fir

Mixed conifers

Ash

Oak

Beech

Birch

Mixed broadleaves

Neigh

Neighbouring woodland







PEFC"









West Strathyre

View 2: Bruaich Grid Ref: NN 556163 Date: 9th January 2017

Visualisation of future habitat and species

Visualisation year

2017

2037

Perspectives produced using natural colour - not shown on key

Scotland's National Forest Estate is responsibly managed to the UK Woodland Assurance Standard.



PEFC"
PEFC"
PEFC116-40-1002