

Copyright Getmapping plc

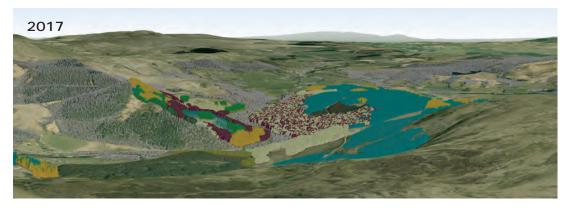
	l & Trossachs est District
West	Strathyre
Visuali	
Visualisatio	
	2017
2027 Felling Phases have a rolling 5 year period and	
for visualisatior	ns start on the date shown above. Phase 1 (1-5 years)
	Phase 2 (6-10 years)
	Phase 3 (11-15 years)
	Phase 4 (16-20 years)
	Phase 5 (21-25 years)
	Phase 6 (26-30 years)
	Phase 7 (31-35 years)
	After phase 7
	Second and subsequent rotation
	Natural Reserve Minimal intervention Long term
	retention Low impact
	silviculture Neighbouring woodland
	Recently felled
Scotland's Nation Forest Estate is	













Copyright Getmapping plc

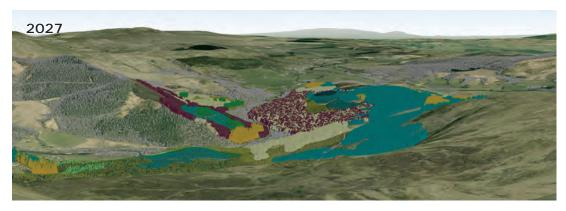
	l & Trossachs		
Forest District			
00620	West Strathyre		
View 5: Ben Ledi Grid Ref: NN 569089			
Date: 9t	h January 2017		
Visualisation of future habitat and species			
Visualisation year			
2	2017		
2	2027		
	Sitka spruce		
	Norway spruce		
	Scots pine		
	Lodgepole pine		
	Larch		
	Douglas fir		
	Mixed conifers		
	Ash		
	Oak		
	Beech		
	Birch		
	Mixed broadleaves		
	Neighbouring woodland		

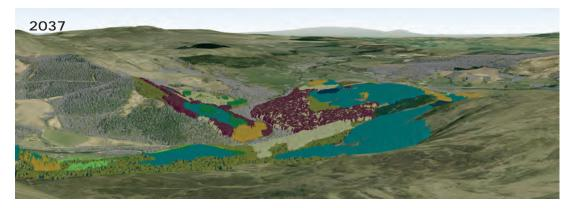
Scotland's National Forest Estate is responsibly managed to the UK Woodland Assurance Standard.











Copyright Getmapping plc

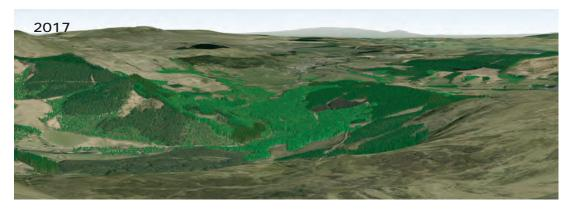
For	Il & Trossachs rest District : Strathyre	
View 5: Ben Ledi Grid Ref: NN 569089 Date: 9th January 2017		
Visualisation of future habitat and species		
Visualisation year		
2027		
	2037	
	Sitka spruce Norway spruce Scots pine Lodgepole pine Larch Douglas fir Mixed conifers Ash Oak Beech Birch Mixed broadleaves Neighbouring woodland	

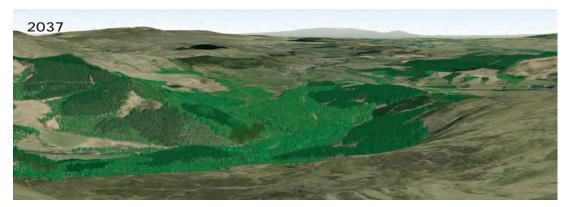












Copyright Getmapping plc

Cowal & Trossachs Forest District

West Strathyre

View 5: Ben Ledi Grid Ref: NN 569089 Date: 9th January 2017

Visualisation of future habitat and species

Visualisation year

2017

2037

Perspectives produced using natural colour - not shown on key



