

Reproduced by permission of Ordnance Survey on behalf of HMSO. (©Crown copyright and database right [2017]. All rights reserved. Ordnance Survey Licence number [100021242]


Copyright Getmapping plc

Cowal & Trossachs Forest District

West Strathyre

View 6: Callander Crags Grid Ref: NN 630088 Date: 6th January 2017

Visualisation of forest management proposals

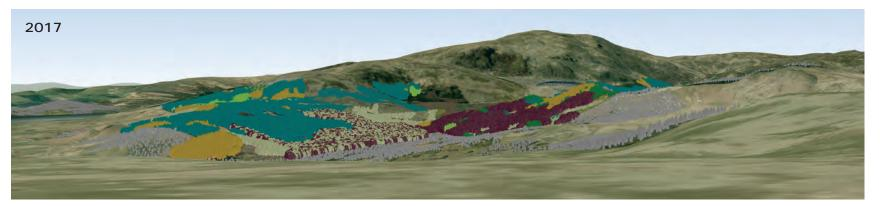














Reproduced by permission of Ordnance Survey on behalf of HMSO. ©Crown copyright and database right [2017]. All rights reserved. Ordnance Survey Licence number [100021242]

Copyright Getmapping plc

Cowal & Trossachs Forest District

West Strathyre

View 6: Callander Crags Grid Ref: NN 630088 Date: 9th January 2017

Visualisation of future habitat and species



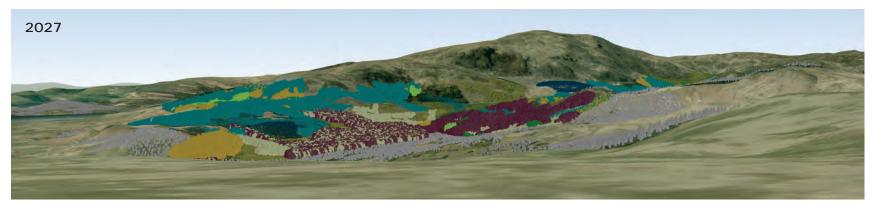


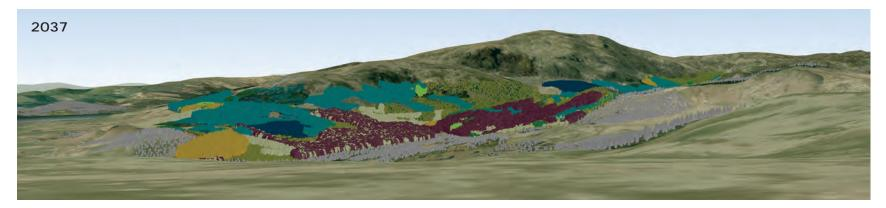
responsibly











Reproduced by permission of Ordnance Survey on behalf of HMSO. ©Crown copyright and database right [2017]. All rights reserved. Ordnance Survey Licence number [100021242]

Copyright Getmapping plc

Cowal & Trossachs Forest District

West Strathyre

View 6: Callander Crags Grid Ref: NN 630088 Date: 9th January 2017

Visualisation of future habitat and species







Scotland's National Forest Estate is responsibly managed to the UK Woodland Assurance Standard.











Cowal & Trossachs Forest District

West Strathyre

View 6: Callander Crags Grid Ref: NN 630088 Date: 9th January

Visualisation of future habitat and species

Visualisation year 2017 2037

Perspectives produced using natural colour - not shown on key

Scotland's National Forest Estate is responsibly managed to the UK Woodland Assurance Standard.



Reproduced by permission of Ordnance Survey on behalf of HMSO. ©Crown copyright and database right [2017]. All rights reserved. Ordnance Survey Licence number [100021242]

Copyright Getmapping plc